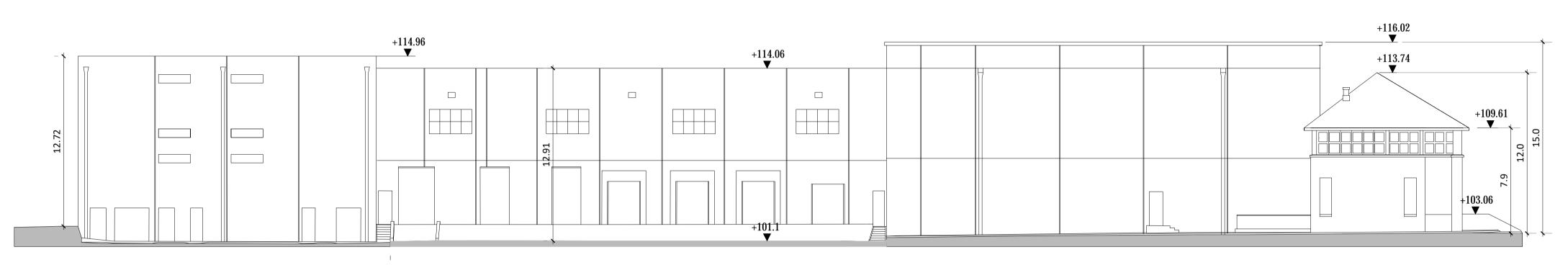
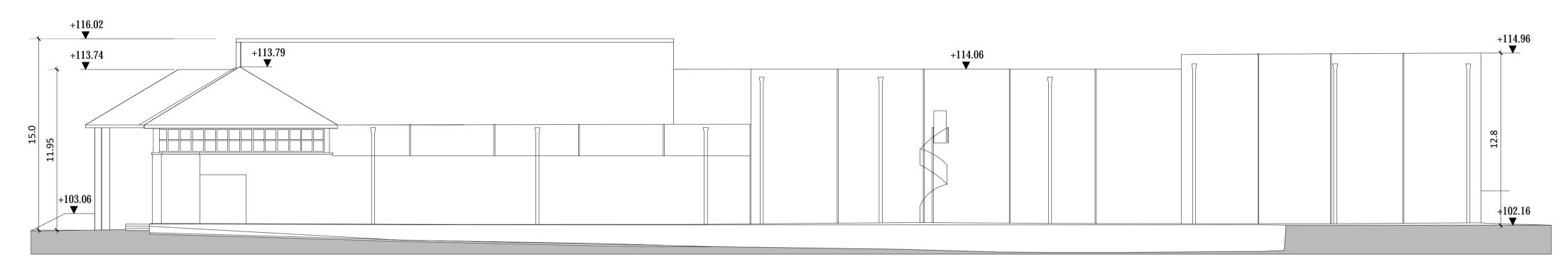


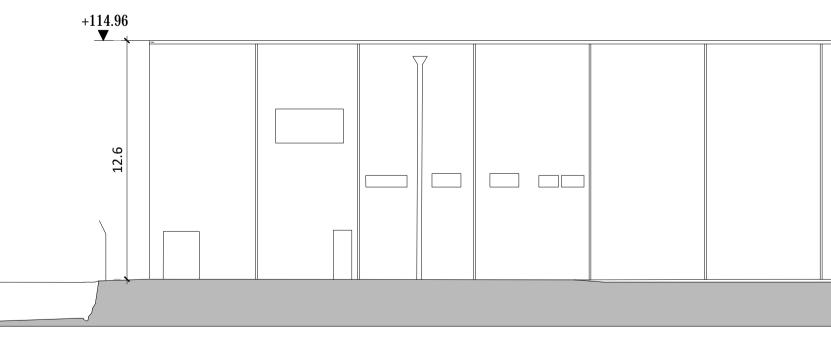
**BUILDING 04 - SOUTH ELEVATION** Scale 1:200



**BUILDING 04 - WEST ELEVATION** Scale 1:200



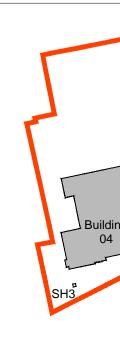
## **BUILDING 04 - EAST ELEVATION** Scale 1:200



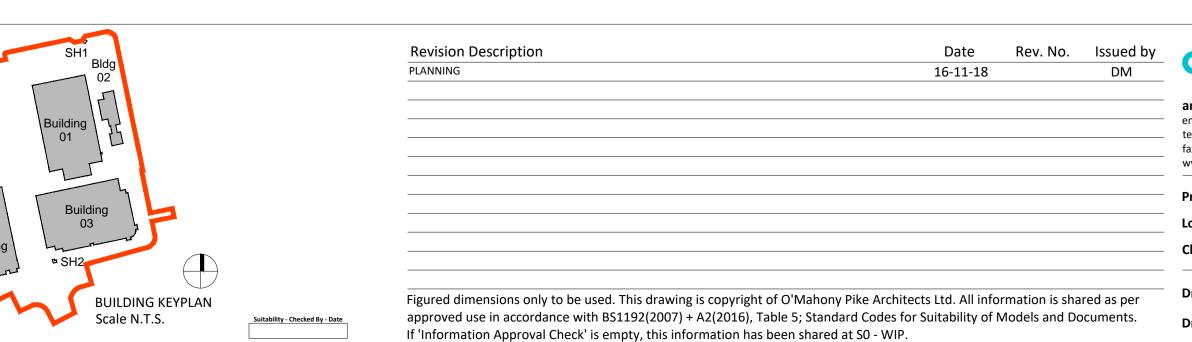
**BUILDING 04 - NORTH ELEVATION** Scale 1:200

**Demolitions - Existing Site Elevations** 

All levels (in meters) are related to malin head levelling datum. All dimensions in millimetres. figured dimensions only are to be taken from this drawing. All work to be carried out in accordance with the current building regulations. All dimensions to be checked on site before work is carried out. All consultants are to be notified of any discrepancies.



+116.02 ▼ Ι +102.52



## o<sup>mahony</sup> pike

architecture | urban design Dublin email: info@omahonypike.com tel: +353 1 202 7400 fax: +353 1 283 0822 www.omahonypike.com

The Chapel Mount St. Anne's Cork City Milltown, Dublin 6 Co. Cork

Cork 26 South Mall

Project Lead: DM Drawn By: RN D06 XN52 Ireland T12 R2RV Ireland Purpose: Planning

Project No.: 1722

Scale @ A1: 1:200 Date Printed: 12.06.18 Current Rev.: -Model No.: 1722-OMP-DW-00-DR-A-XX-20904

Project: Location: Atlas GP Ltd. Client:

Belgard Gardens Tallaght, Dublin

Drawing Title: Demolitions - Existing Site Elevations - Building 04 (Belgard Square) Drawing No.: 1722-OMP-DW-00-DR-A-XX-20904

Suitability - Checked By - Date